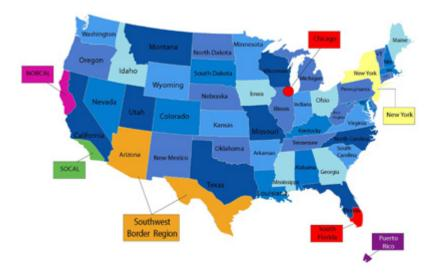
QUICK LINKS

HIFCA (/hifca-regional-map)

BSA Forms (/resources/filinginformation)

Chapter X Main Page (/resources/statutesregulations/chapter-x)

HIFCA Regional Map



Region	Area Jurisdiction by Counties
California Northern District	Monterey, Humboldt, Mendocino, Lake, Sonoma, Napa, Marin, Contra Costa, San Francisco, San Mateo, Alameda, Santa Cruz, San Benito, Monterey, Del Norte
California Southern District	Los Angeles, Orange, Riverside, San Bernardino, San Luis Obispo, Santa Barbara, Ventura
Southwest Border	Arizona - All Counties Texas - Counties Bordering, and adjacent to those bordering, the US and Mexico Boundary (/sites/default/files/shared/southernborder.pdf)
Chicago	Cook, McHenry, Dupage, Lake, Will, Kane

New York	New York - All Counties New Jersey - All Counties
Puerto Rico	Puerto Rico - All Areas
	U.S. Virgin Isles - All Areas
South Florida	Broward, Miami-Dade, Indian River, Martin, Monroe, Okeechobee, Palm Beach and St Lucie



Resources (/resources) Contact (/contact) About (/what-we-do) Careers (/cutting-edge-opportunities) Newsroom (/news-room)

Contract Opportunities (/about/contract-opportunities)

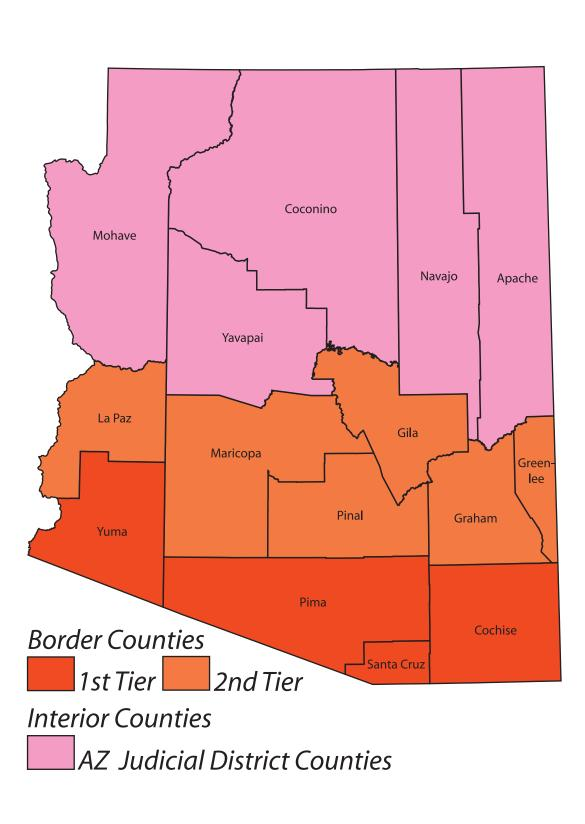
Get News Updates (https://service.govdelivery.com/accounts/USFINCEN/subscriber/new)

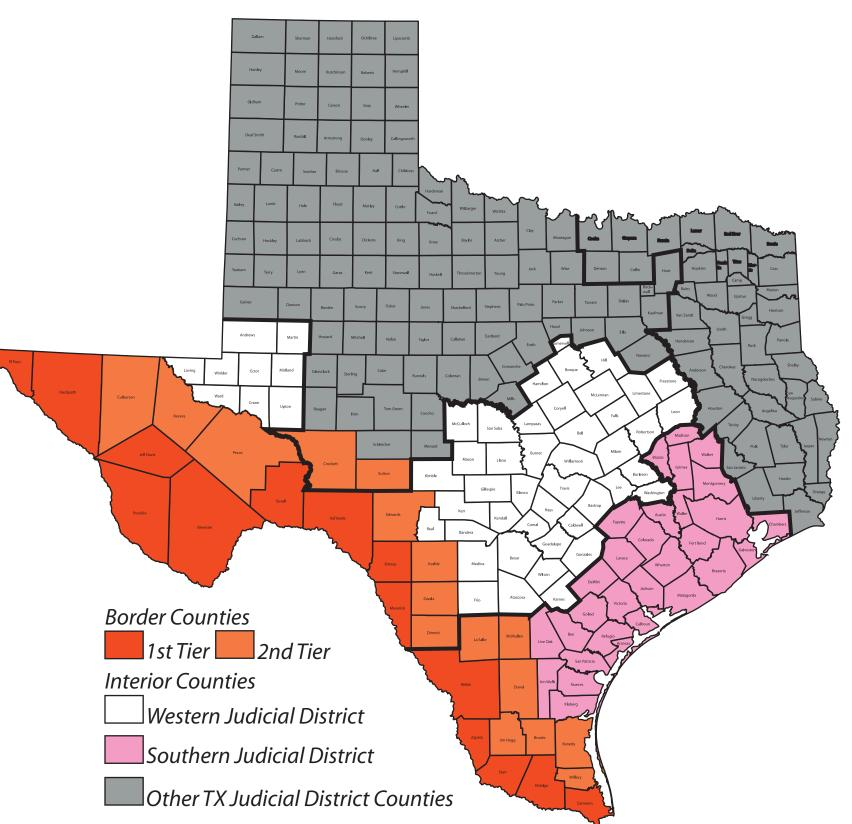
Languages

USA.gov (https://www.USA.gov) | Regulations.gov (https://www.Regulations.gov) | Treasury.gov (https://www.treasury.gov) | IRS.gov (https://www.IRS.gov) | Freedom of Information Act (FOIA) (/freedom-information-act-foia-and-guide-accessingfincen-information) | NO FEAR Act (https://home.treasury.gov/footer/no-fear-act) | Vote.gov (https://vote.gov/) | Accessibility (/accessibility) | EEO & Diversity Policy (/equal-employment-opportunity-and-diversity-policy) | Privacy Policy (/privacysecurity) | Public Posting Notice of Finding of Discrimination (https://home.treasury.gov/footer/no-fear-act) | Security and Vulnerability Disclosure Policies (VDP) (/security-and-vulnerability-disclosure-policies)

SOUTHWEST BORDER

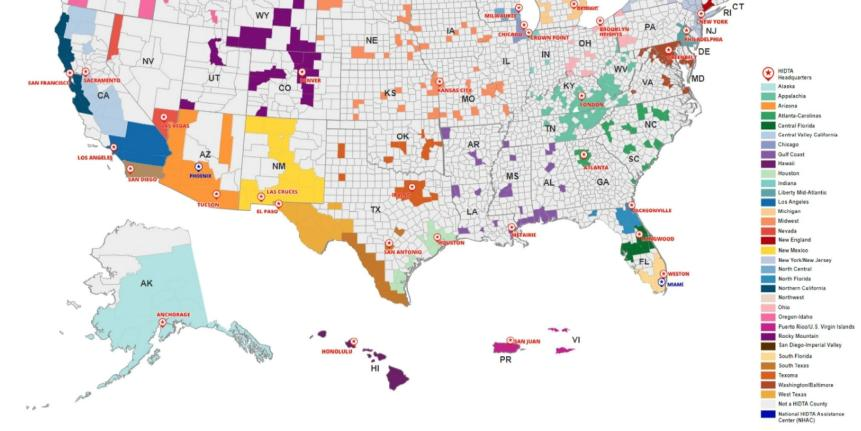
SOUTHWEST BORDER HIFCA GEOGRAPHICAL AREAS OF RESPONSIBILITY Arizona and Texas (Western & Southern) Judicial Districts



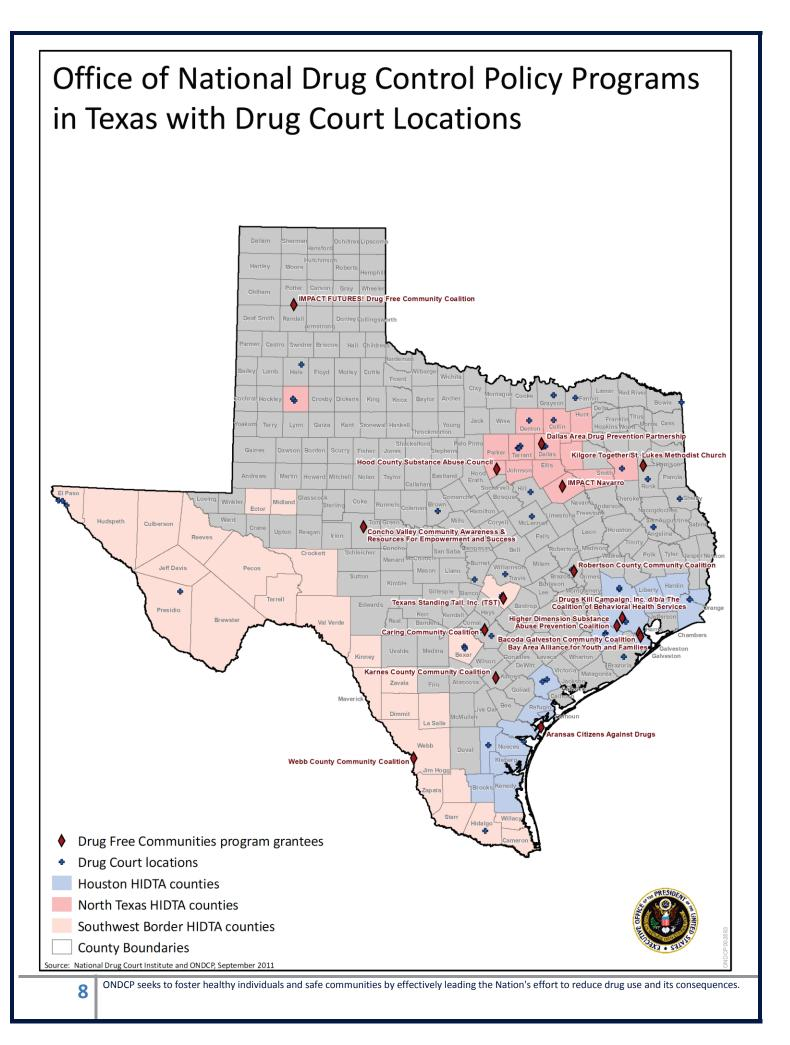




E E DIS				н	GH INTENSITY DR	RUG TRAFFICKIN	
HDTA Overview 🗸	Office of Nation	nal Drug Control Policy (ONDCP)	Overdose Res	sponse Strategy (ORS)	Overdose Detection	Mapping (ODMAP)	Intelligence Centers
National Marijuana Ir	nitiative (NMI)	National Emerging Threats Ini	tiative (NETI)	Domestic Highway E	nforcement (DHE) 🧹	National HIDTA A	ssistance Center (NHAC)
	3						
- And	Seattle WA			- Andrew of		VT NH	>



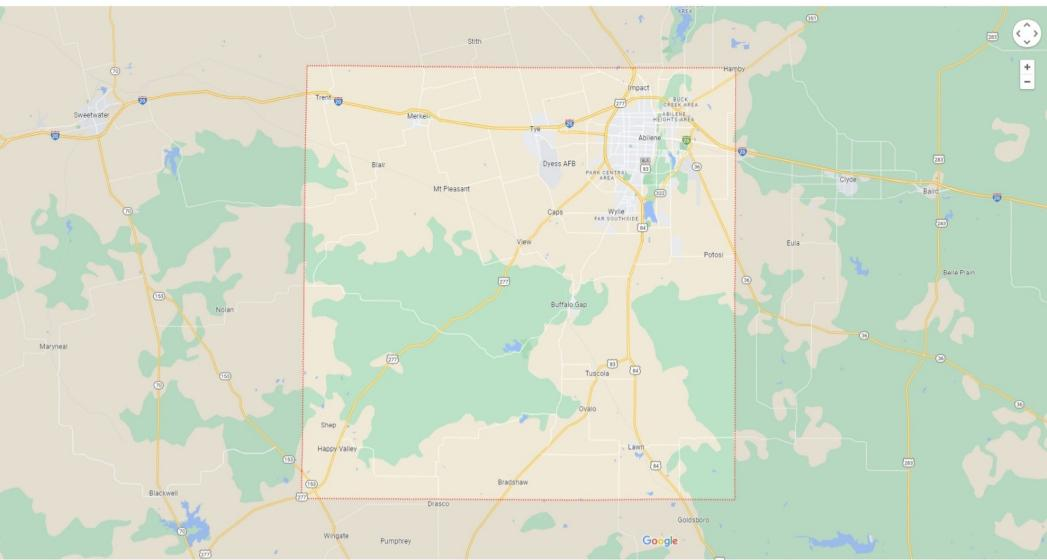






Taylor County

You can enter notes here.



Map data ©2023 Google 2 mi

Prin

Cancel

